

# NATIONAL AGENCY FOR CADASTRE AND LAND REGISTRATION





KIEV
22<sup>nd</sup> February 2018
Constantin ENE



## **TABLE of CONTENTS**

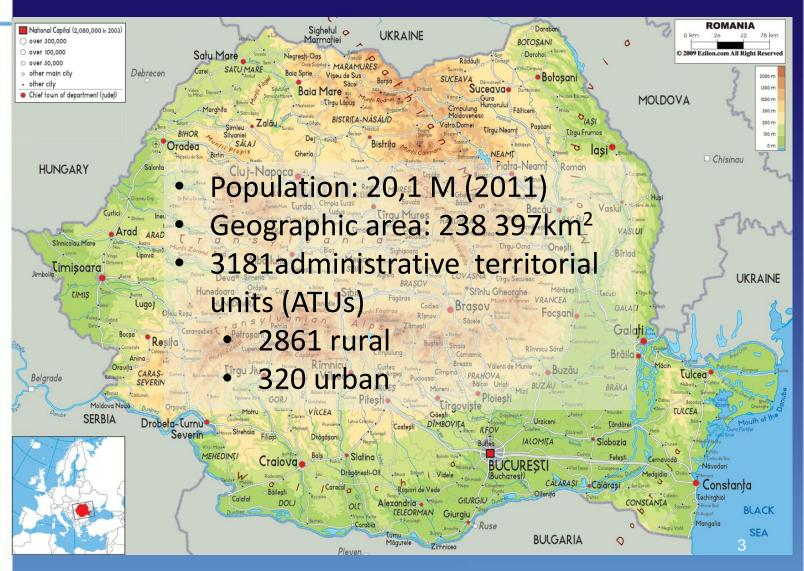


- Presentation of the National Agency for Cadastre and Land Registration of Romania
- 2. INSPIRE: transposition
- 3. INSPIRE: implementation
- 4. INIS Geo-portal



### Romania







## National Agency for Cadastre and Land Registration (ANCPI)



- Public institution affiliated to the Ministry of Regional Development and Public Administration
- Created in 2004 through the merger of:
  - the cadastre offices under the Ministry of Administration and Interior
  - the land book registers under the Ministry of Justice
- Self-financed organization since late 2017



## National Agency for Cadastre and Land Registration (ANCPI)



#### Responsibilities:

- maintains cadastre and land book registers
- provides geodetic infrastructure, topographic mapping and NSDI
- Implements the INSPIRE Directive

#### Staff and offices:

- 2880 employees
- 42 county Offices for Cadastre and Land Registration (OCPIs)
- CNC: National Mapping Center (CNC)



# ROMÂNIA

## **ANCPI: Mandate**

- ✓ The sole authority in the field of cartography, cadaster and land registration in Romania;
- ✓ ANCPI establishes the strategy within its field of activity and develops regulations within the general governmental policy;
- ✓ ANCPI insures the implementation of strategies through the subordinated institutions (OCPIs and CNC);



### ANCPI: VISION



- ✓ To develop and maintain an unitary cadastre and land book system nationwide,
- ✓ To create mechanisms and procedures that are guaranteeing and protecting property rights,
- ✓ To support and contribute to the social and economical development of Romania.



## **INSPIRE**



- The objectives of the INSPIRE Directive are included under the European Commission's priorities set in the 2015 Strategy related to the European Single Digital Market.
- INSPIRE is relevant for the cross-sectoral interoperability in the public sector (by reviewing the European Interoperability frame)
- Principles: "exclusively digital" și "single use"



# ROMÂNIA 1918-2018 I SARBATORIM ÎMPREUNA

## **INSPIRE: Transposition**

- Government Ordinance no. 4/2010 on the establishment of the National Infrastructure for Spatial Information (INIS) in Romania, republished
- Subsequent acts
  - Government Decision no. 493/2010 on the approval of the Regulation for organization and functioning of the INIS Council, with amendments and completions
  - Government Decision no. 579/2015 for the establishment of public authorities' responsibilities
  - Government Decision no. 38/2016 for the approval of the Activity Plan of the INIS Council



## **INIS:** Coordination



- Coordination structure INIS Council
  - strategic role
  - operational role
- Groups of experts
  - selected based on professional criteria specific to spatial data themes,
  - duties, tasks and decision-making powers as to ensure their stability,
  - active and permanent participation.



## **Groups of Experts**



### Role: assist the activity of INIS Coouncil

- Expert Group "Metadata and spatial data"
- Expert Group "Network featured services"
- Expert Group "Data sharing"



## **INIS Geoportal**



#### www.geoportal.gov.ro



- access point EU INSPIRE Geoportal to the national spatial data infrastructure through the registration of search service
- provides the ability to manage and publish metadata documents for INIS members
- metadata are discovered through the search service compliant with INSPIRE




## Ministry of National Defence Military Topographic Department - Geoportal





https://www.geomil.ro/
(federated with INIS geoportal)



Digital Terrain Elevation Data Level 1 – 2004, Geotiff



GN\_Download



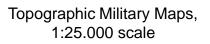
OI\_Download



Geographical Names (GML INSPIRE)



Orthoimages – RGB – Sterographic 1970







- Geocatalogue INIS Geoportal
  - List of Spatial Data Managers
  - http://geoportal.gov.ro/Geocatalog
  - Metadata management Application
- Viewing Applications
  - View of TopRO5, orthoimgaes releases from 2005, 2008, 2009 and 2010-2013.



### TOPRO5

#### Reference topographic plan



#### **Administrative**

- Limits of administrative territorial units: counties, cities, communes
- intravilan limits of administrative territorial units



#### **Hydrography**

- Running and standing water
- ·dams



#### Transportation

- •roads, street nomenclature and administrative numbers
- ·Railways and rail stations
- Harbors and airports



#### **Constructions**

- buildings in urban localities
- Buildings in rural localities (under construction)



#### TOPRO5

#### Reference topographic plan



#### Geodetic and Interest points

- triangulation points , order I-IV / national GPS network
- resorts, border crossing points on roads and railroads
- Points of interest for the 320 urban localities



#### Geographical names

•Toponimics – names or relief units, peaks, tops, ridges, names of forests, names of places and other apelations



#### Land cover

•All the categories of land use

M-34-C	M-34-D	M-35-C	M-35-D
	L-34-B	L-35-A	L-35-B
L-34-C	L-34-D	L-35-C	L-35-D
K-34-A	K-34-B	K-35-A	K-35-I

#### Reference systems and nomenclature specific to each scale

1:2.000, 1:5.000, 1:10.000, 1:25.000, 1:50.000, 1:100.000, 1:500.000, 1:1.000.000



## TopRo50 reference topographic map of Romania







#### Viewing application

-Instruments related to cadastre information and correlation services - spatial analysis - data from National Agency for Cadastre and Registration, National Administration "Romanian Waters" and Ministry of Environment:

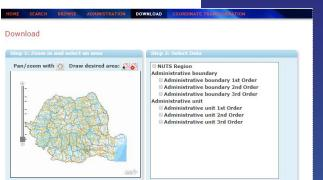
- identification of cadastral parcels and of buildings located in a certain protected area;
- identification of cadastral parcels located in a certain flooding strip;
- for citizens to notice correlation errors between postal address and related cadastral number of a parcel (immovable);
- *identification* of those immovables *that may suffer an impact* in case of certain construction works.





#### View Application for immovables

- Viewing of immovables, administrative territorial limits, orthoimagees in 2005, 2008, 2009, 2010, 2012 releases



INSPIRE pune natura pe harta ta

- Date spatiale pentru ariile naturale protejate -

cu specificațiile tehnice INSPIRE pentru ariile naturale protejate,

inclusiv a siturilor Natura 2000, având în vedere

#### **Download Application**

Allows downloading of ATUs limits in various formats;

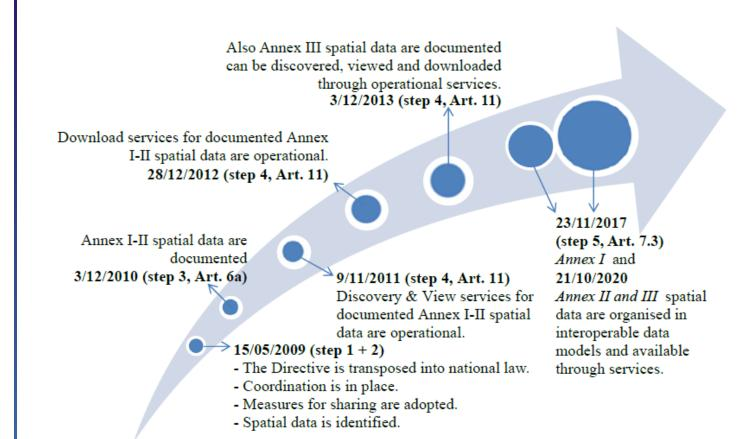
#### Ministry of Environment

Acquiring spatial datasets in line with INSPIRE technical specifications for protected natural areas, including Natura 2000 sites, in view of optimizing their management facilities.



## ROMÂNIA 1918-2018 | SÁRBÁTORIM ÎMPREUNÁ

## **INSPIRE:** Calendar



REPORT FROM THE COMMISSION TO THE COUNCIL AND THE EUROPEAN PARLIAMENT on the implementation of Directive 2007/2/EC of March 2007 establishing an Infrastructure for Spatial Information in the European Community (INSPIRE) pursuant to article 23



### **Difficulties**



- ✓ Lack of specialised staff
- ✓ Non-allocation of funds needed to achieve specific objectives and activities
- ✓ Failure to meet implementation deadlines
- ✓ Need to involve decision-makers in the work of the INIS Council
- ✓ Lack of national data policies



### **Courses of action**



- -Strenghtening institutional capacity by investing in human and tangible resources;
- -Interoperability —the obligation of activity managers to provide access to data and services in a unified and standardized context;
- -Data Sharing and sharing data avoiding data duplication and multiple funding for creating them;
- accessing European funds that can help develop solutions and tools which can be used by all public authorities (reusable components) that can improve efficiency across multiple domains.





## Thank you!